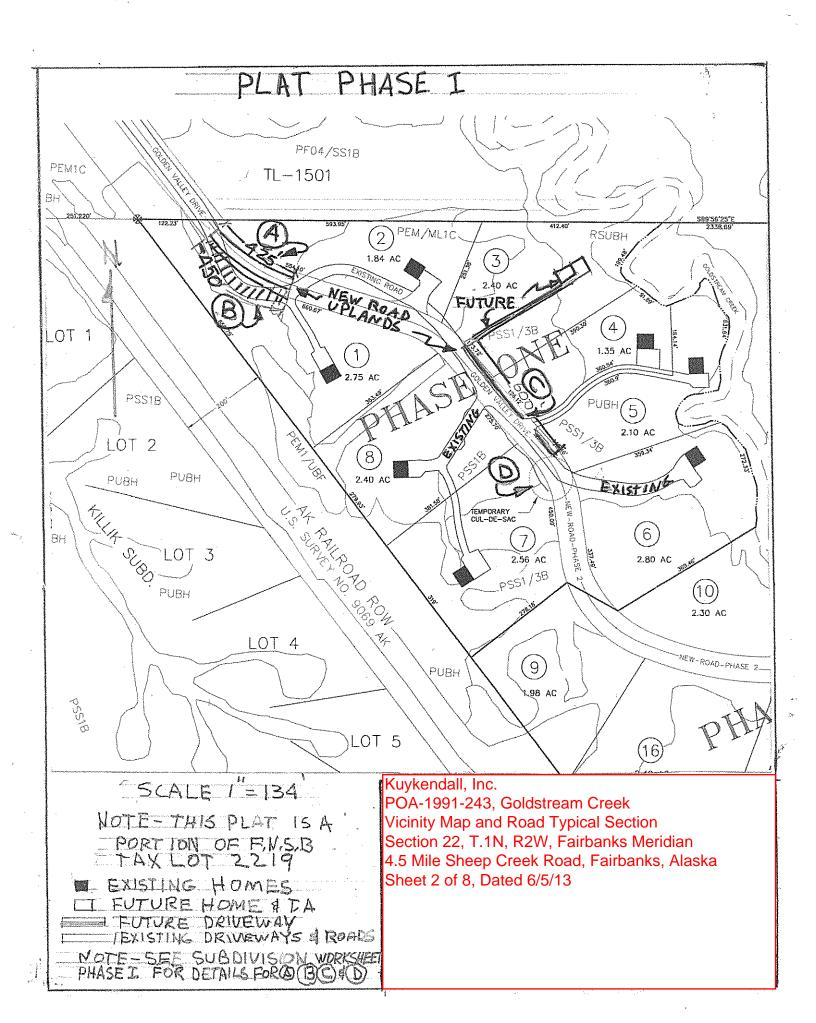


NOTE - DRIVEWAYS
CONSTRUCTED SAME AS
MAIN ROAD - EXCEPT 8'
DRIVING SUREACE AND
12'TOTAL WINTH.

Kuykendall, Inc.
POA-1991-243, Goldstream Creek
Vicinity Map and Road Typical Section
Section 22, T.1N, R2W, Fairbanks Meridian
4.5 Mile Sheep Creek Road, Fairbanks, Alaska
Sheet 1 of 8, Dated 6/5/13



Subdivis	sion Wor	ksheet	PH	ASE	ALCONOMISSON OF THE PROPERTY O	Date:	3/25	113	
Name of A	oplicant:	KUYKI	ENDA	and animal of and animal of the second	1 Comment				
	ire parcel (a etlands on p ividual lots:		18,20 7,4 1,35	acres. acres to	2,80	acres.			
		I	 	Fill:					
		Item	Length	Width	Depth	Total	Total		
		Amount	(feet)	(feet)	(feet)	ft ²	Acres		
House	Pads: 🔪								
Drive	ways:	8201		28414	4/_	22,416	,514		
Septic (3ystems:/		<u> + 02 = </u>	**************************************	<u> </u>	· · · · · · · · · · · · · · · · · · ·			
					Total:	22,416	514	Adversaring Control	
					i Ulai.	e		4	
	GOLL			Fill:				7	
		DRIVE	Length	Width	Depth	Total ft ²	Total		
	Road NE	d Name	(feet)	(feet)	(feet)	1	Acres		
Road:	(A) (C)	<u> Kve .</u>	425'	24'	1,5	10,200	<u>†, 234</u>		
Road:	的是	ROAD	450	17'	?	7,650	47.17.5	(Subtracted)	
Road:	DYIO	EA ROAD	600	3,5	125	2,100			
		<u>= [7_4},/05</u>		<u> </u>	Total:	4250	1707		
						·· * *			
				Fil:					
_		Item			24164440.11231230.11256461477748444118111177474	Total	Total		
	,400000.	Amount		Diameter (ft	<u>) </u>	ft ²	Acres		
Cul	de sac: $ig(ig)$)		A.	1860ABC	53108	,07/		
		1	200 AG	REEWE	NTS WI	2300		ooside.	
		,	4 LENT	DURING			Acres		
			VISIT.						~
		Tota	il Amount c	of Fill for Pro	ject:	<u> 130,174</u>	1 .6		
							3		
Roads w	ould be cons	structed by:	Applicant	Consultant	:	(Circle One	∍) -		
Lots wou	ld be sold (c	heck appropr	riate one, ex	plain as nee	ded in spac	e below):			
· · · · · · · · · · · · · · · · · · ·		mprovements with house p		ays and sept	ic system a	ireas.			
With the second section of the second	A house o	or other struct	ture would b	e built before	e lots are s	nld	ndall, Inc.		
						1 1	•	Goldstream Creek	
								Road Typical Sec	
							3 of 8, Date	* *	

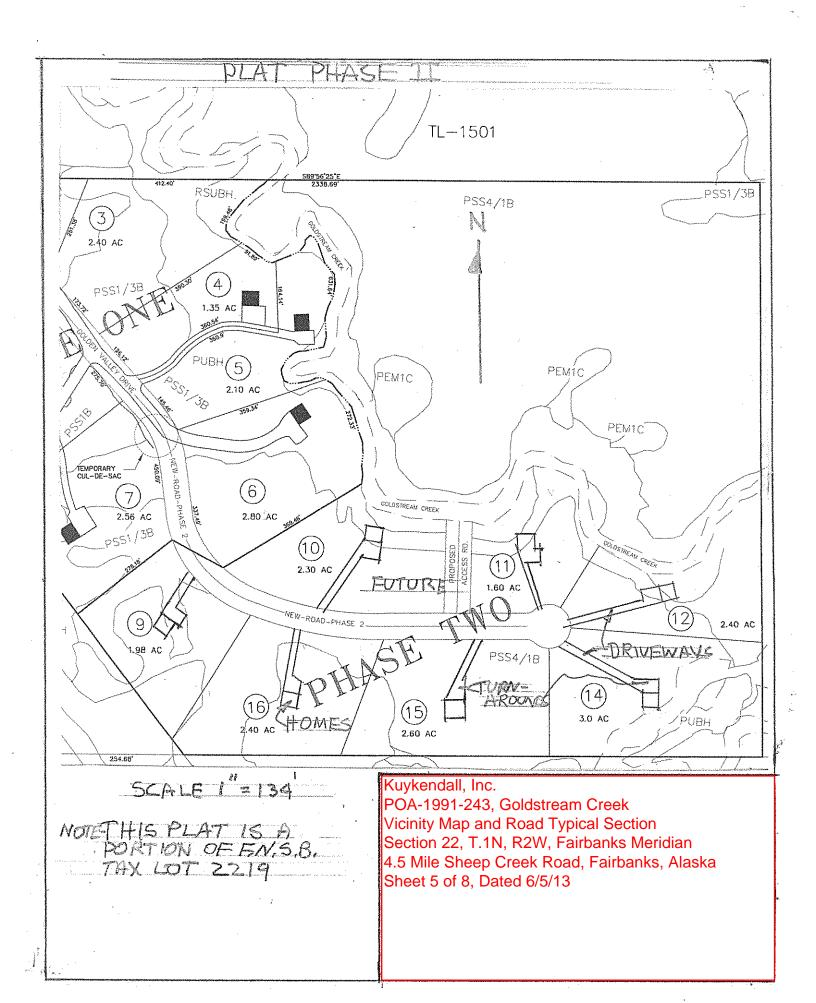
PHASE I WORK SHEET BREAKDOWN FOR INDIVIDUAL LOTS

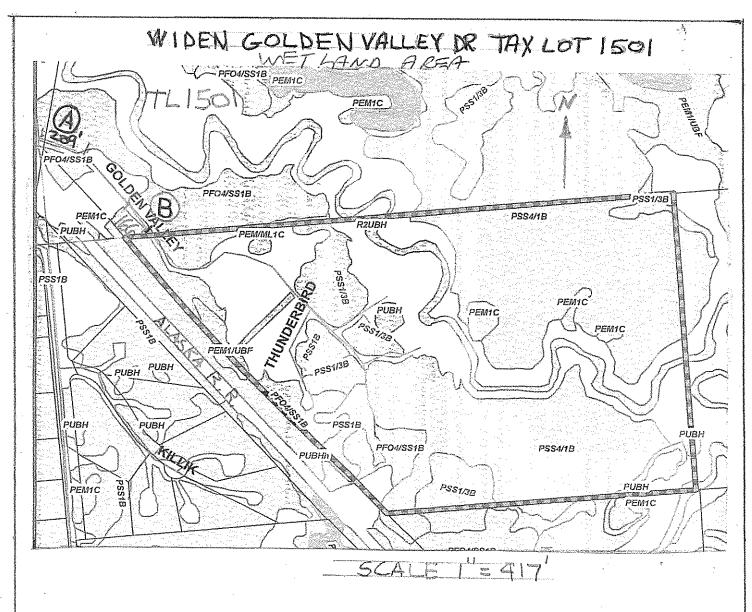
407	PORIVEWAYS	FARKING	SEPTIC SYSTEMS	HOUSE PADS	FUTURE.	SOFT	YRS
1.	EX.	tures X	UP.	U.R.	3000	2000 SQE	
2,	EX,	Encourse X , >	EXISTING	U.P.	1500 SQFT	1500 SOFT	To company the factor of the f
3	208 X12W10	900	1,000		2000 - Oe, FT	6400 SOF	
4	Ex,	Ex,	1000	EX,		3000,	
5	James X, pr	F.X	U.P,	W.F.	2000	200	
6	EX,	EX,	E X	EX	2000	2000	
7	Same X p	EX,	1000	1200	2000	4400	•
8	form X	Final X,	U.P.	Land X	1116	1116	
7	MLS				ega er ega e	22,91650	Same design

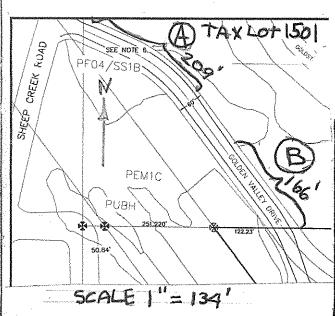
EX, = EXISTING U.A. = UPLANDS

GOLDSTREAM CREEK LINEAL FROM GEOF CREEK BANK 1000'. Kuykendall, Inc.

POA-1991-243, Goldstream Creek Vicinity Map and Road Typical Section Section 22, T.1N, R2W, Fairbanks Meridian 4.5 Mile Sheep Creek Road, Fairbanks, Alaska Sheet 4 of 8, Dated 6/5/13







NOTE - ROAD IS TO BE WIDENED 3.5, ON EACH SIDE, SEE SHEET. 7.0F.8_ FOR DETAILS,

Kuykendall, Inc. POA-1991-243, Goldsti

POA-1991-243, Goldstream Creek Vicinity Map and Road Typical Section Section 22, T.1N, R2W, Fairbanks Meridian 4.5 Mile Sheep Creek Road, Fairbanks, Alaska Sheet 6 of 8, Dated 6/5/13

Subdivicion	Worksheet

PHASE II

Den 3/25/13

Subdivision Wor	Ksheet	•		•	Date:	0/45/	<u> </u>	
Name of Applicant:	KUYK	ENDA	LL	<u>NC</u>	P.C	D.A1	991-	2.43
Size of entire parcel (ad Acres of wetlands on p Size of individual lots:		16,25	acres. acres to	3.0	acres.			
			Fill:					
Living and the second s	Item	Length	Width	Depth	Total ft ²	Total Acres		
	Amount	(feet)	(feet)	(feet)	16	- ADIGS		
House Pads:		e e						
Driveways:	>7-4	975 (0807	18+	54.546	, /, 29		
Septic Systems:	OR - PI	224	S excelence of					
			*					
,		1	<u></u>	Total:	56,546	1,29	. •	
			F111:		1			
grant, political in anti-state state of the		Length	Width	Depth	Total	Total		
	l Name	(feet)	(feet)	(feet)	ft ²	Acres		
Road: OR, PHA	VALEY SE T	1035	24'	15	24,840	,570		
	G.V. Pa	209	71	3,	1,463	,033		
Road: WIVEN G		166'	7/	1,5	1.162	.026		
TAX LOTISOI DIRECT			<u> </u>	Total:	27,465	1629		
					. f			
			Fill:				•	
	Item				Total	Total		
	Amount		Diameter (ft ²	Acres		
Cul de sac:		SHELLDE	: हि = 'ठ7	6,217	,/42.			
TEMP TURN	TAKE N	UP TEMS	TURV Dogodova	3108		environmente de la companya del companya de la companya del companya de la companya del companya de la companya de la companya de la companya del companya de la companya dela companya de la companya de la companya de la companya de la companya dela companya de la companya dela companya		
AROUND	*	•			ft²	Acres	•s	
	87, 120	2,	шина					
Roads would be cons	tructed by:	Applicant	t Consultar	nt	(Circle One)	\		•
	provements	i .						
	with house p				old			
A nouse o	r other struct	inte Monia C	e Duni Deloi	មេ មេទេ ៩មេ ទ	Kuyken	dall, Inc.	1. 1	0

POA-1991-243, Goldstream Creek Vicinity Map and Road Typical Section Sheet 7 of 8, Dated 6/5/13

PHASE IL WORKSHEET BREAKDOWN FOR INDIVIDUAL LOTS

程	DRIVE WAYS	PARKWG	SETTLENS	HRYSE.	FUTURE	SAFT	NDS
9	137×12/WIDE	900. Spft	1000 50-F	1200 00 FT	3000 2014	7744 50FT	
10	170×12=	900 SQf+	1000	1200	3000	8190	La Company of the Com
11	163 X12W.		1000	1200	3000 -		
1 2,000	187×12W	900	1000	1200	3783	9/23	
14	2014 X 12 W	900	1000	1200	3000	8548	
15	120×12= 14400F	900	1000	1200	3000	7,540	
16	108 Yn = 1296	900	1000	1200	3000	7396	*
						And the state of t	And the second s
and an	Separation of the common temperature of the					Secretary of the control of the cont	
To	7ALS_				I.	56,546	

GOLD STREAM CREEK LINEAL FOOTAGE OF CREEK BANK 1225

Kuykendall, Inc.

POA-1991-243, Goldstream Creek Vicinity Map and Road Typical Section Section 22, T.1N, R2W, Fairbanks Meridian 4.5 Mile Sheep Creek Road, Fairbanks, Alaska Sheet 8 of 8, Dated 6/5/13